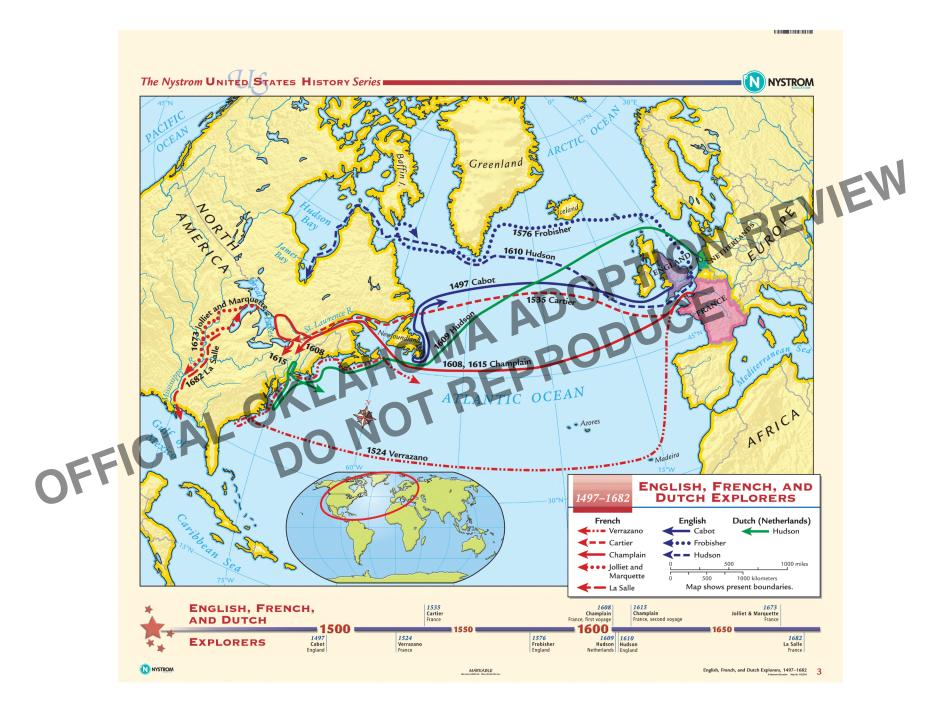


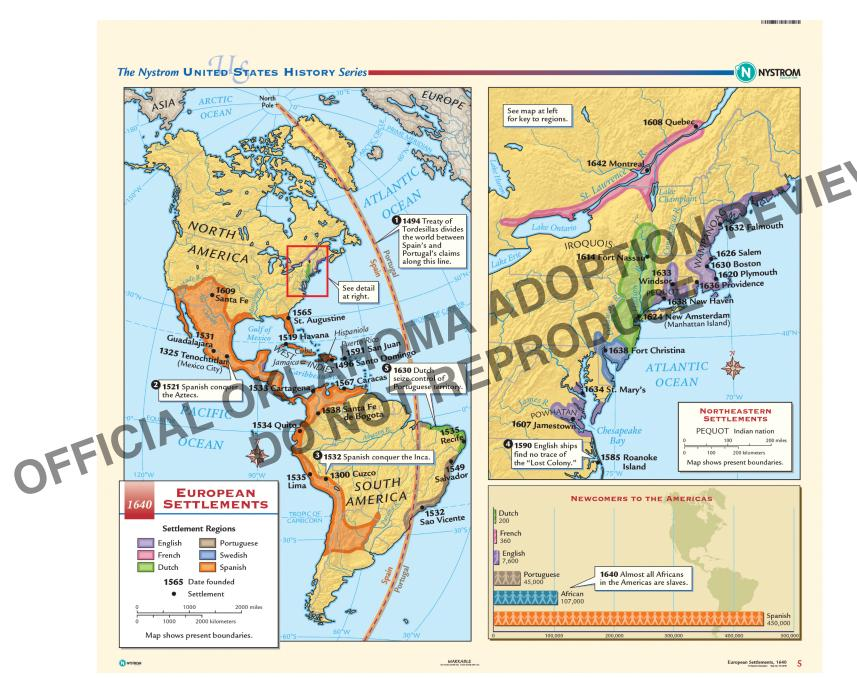


NYSTROM

MARKABLE

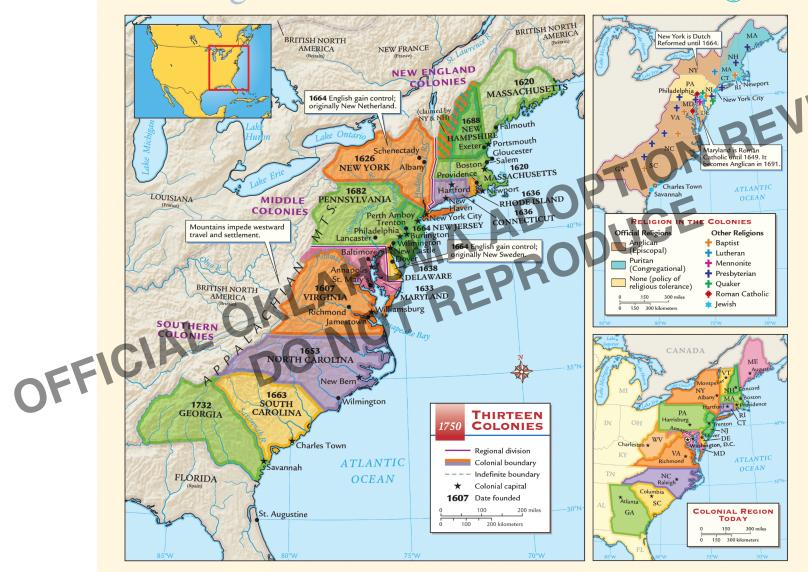
Spanish Explorers, 1492–1543 2





The Nystrom United STATES HISTORY Series





MARKABLE the warn could be sit. Ones shortly after use

The Nystrom UNITED STATES HISTORY Series NYSTROM **TRIANGLES SLAVERY IN THE** mid-1700s OF TRADE **BRITISH COLONIES** Where Slaves Worked Trade routes Households Small farms Workshops Rice plantations Merchant ships Fobacco plantations Indigo plantations Slave trade Arrows are proportional to numbers of slaves 100 200 kilometers carried on each route. SOUTH AMERICA ATLANTIC NC **OCEAN** AFRICA 28,000 Danish Caribbean 4,000,000 to Brazil GA **PACIFIC** SOUTH Charles Town **AMERICA** OCEAN 1,670,000 others die in passage to the Americas. DESTINATIONS OF THE SLAVE TRADE

> MARKABLE Or same and to the Charlest State of

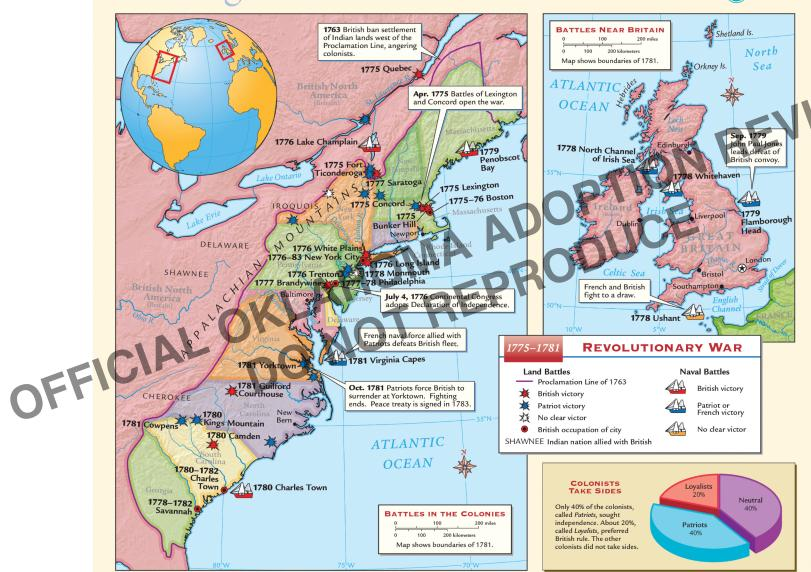
Slavery in the Americas, 1400s to 1800s

Slave trade, 1400s to 1800s

NYSTROM

The Nystrom United STATES HISTORY Series





NYSTROM